City of San Bruno



Districting Public Hearing #2



Election Systems

Currently, San Bruno uses an "at-large" system to elect city councilmembers

2. "From District" or "Residence" Districts

On March 10, 2020, San Bruno adopted a resolution of intent to transition to by-district elections



California Voting Rights Act (CVRA)

- Written to specifically encourage "by-district" elections
- Makes it significantly easier for plaintiffs to force jurisdictions into "by-district" election systems
- Liability determined only by the presence of racially polarized voting
- San Bruno avoided potentially costly litigation by proactively adopting a resolution to transition to "bydistrict" elections



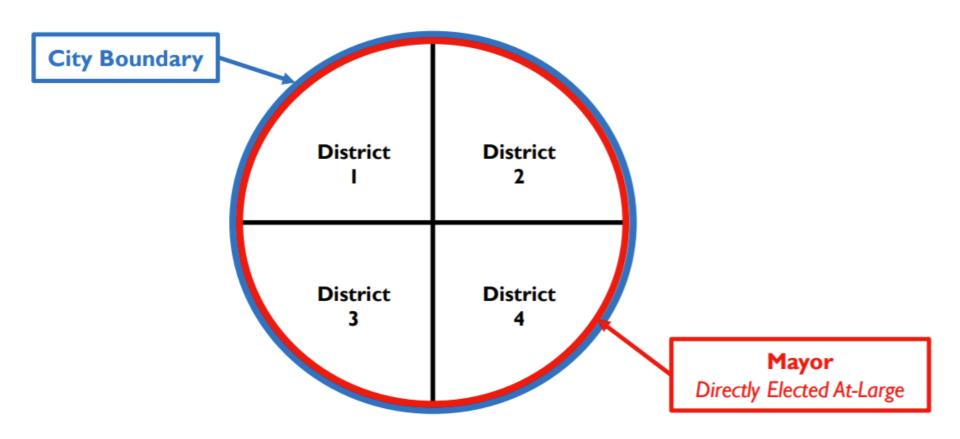
San Bruno's Transition to Districts

- San Bruno currently has a directly-elected mayor and a 4-member City Council *
- □ It is currently proposed that there will be four City Council districts and a Mayor elected at-large, so beginning in 2022 each resident would vote for a Council Member to represent their specific district plus a Mayor to represent the City as a whole.

* Voter approval may be required to alter this structure (established by Prop F in 1977)



San Bruno's Transition to Districts





Why Community Members <u>Should Care</u>

- Democracy works better when people are engaged.
- Residents know their communities and neighborhoods best.
- Opportunity to ensure fair and equal representation for all community members.
- □ The way district lines are drawn will determine which neighborhoods and communities are represented by each Council Member.



Process Goals

Community Members Learn From the Experts

Experts Listen to the Community

Community Members Are Empowered to Give Effective Feedback



Districting Timeline

Step	Description
Census Data Release August 12, 2021	Census Bureau releases official 2020 Census population data
California Data Release September 20, 2021	California Statewide Database releases official 'prisoner- adjusted' 2020 redistricting data
Two Initial Hearings September 28, 2021 October 19, 2021	Held prior to release of draft maps to receive public input on the composition of districts
Community Workshops Nov. 1 & TBD	Informational presentation and demo of public mapping tools
November 2021 – January 2022	Time for the public to draw and submit maps
Two Hearings on Maps January 25, 2022 February 22, 2022	Two meetings to discuss and revise the draft maps and to discuss the election sequence



Districting Timeline (cont.)

Step	Description
Public Hearing 5 - Introduction March 8, 2022	First reading/introduction of ordinance
Public Hearing 6 - Adoption March 22, 2022	Second reading/adoption of ordinance. Final map must be posted at least 7 days prior to adoption. Second reading/adoption is at least five days after introduction.



Legal Criteria for Districts

1. Federal Law

- ✓ Ensure equal population
- ✓ Comply with federal Voting Rights Act
- ✓ Prevent racial gerrymandering

2. California Law

- 1. Ensure geographic contiguity
- Minimize division of neighborhoods & "communities of interest"
- 3. Create easily identifiable boundaries
- 4. Maintain compactness
- ✓ Do not "favor or discriminate against a political party"

3. Other Goals

- Minimize changes to election cycles
- Respect voters' choices
- Anticipate future growth

Do not bypass a nearby population to take in a more distant population



Demographic Summary

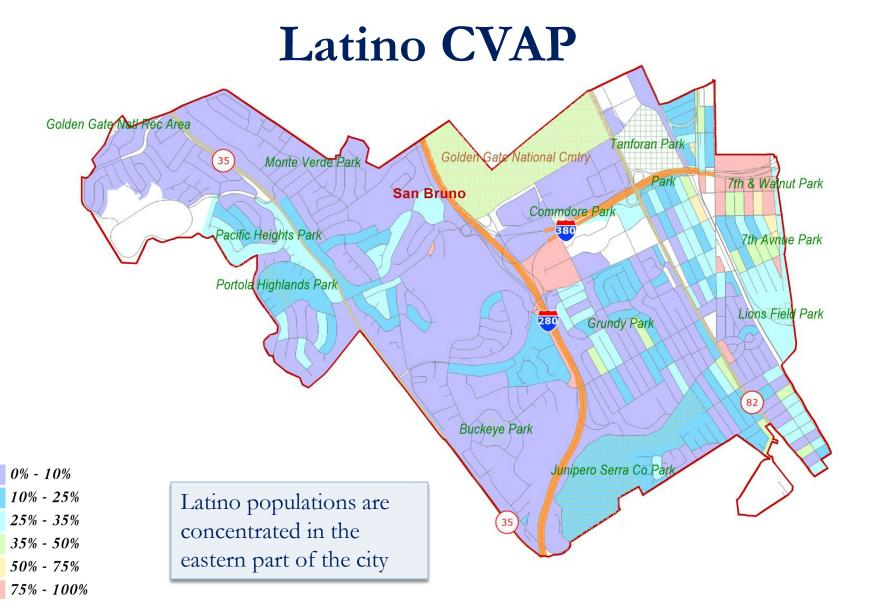
City of San Bruno - 2020 Census				
2020	Total Population	43,908		
	% Hisp	28%		
	% NH White	30%		
	% NH Black	2%		
	% Asian- American	35%		
Citizen Voting Age Pop (CVAP)	Total CVAP	29,777		
	% Hisp	23%		
	% NH White	38%		
	% NH Black	1%		
	% Asian/Pac.Isl.	36%		
Age	age0-19	21%		
	age20-60	59%		
	age60plus	21%		
Immigration	immigrants	37%		
	naturalized	67%		
Language spoken at home	english	50%		
	spanish	19%		
	asian-lang	19%		
	other lang	12%		

Ideal District Size: Each district must contain about 10,977 people

Child in Household	child-under18	31%
Household Income	income 0-25k	9%
	income 25-50k	12%
	income 50-75k	10%
	income 75-200k	50%
	income 200k-plus	19%
Housing Stats	single family	59%
	multi-family	35%
	rented	41%
	owned	59%

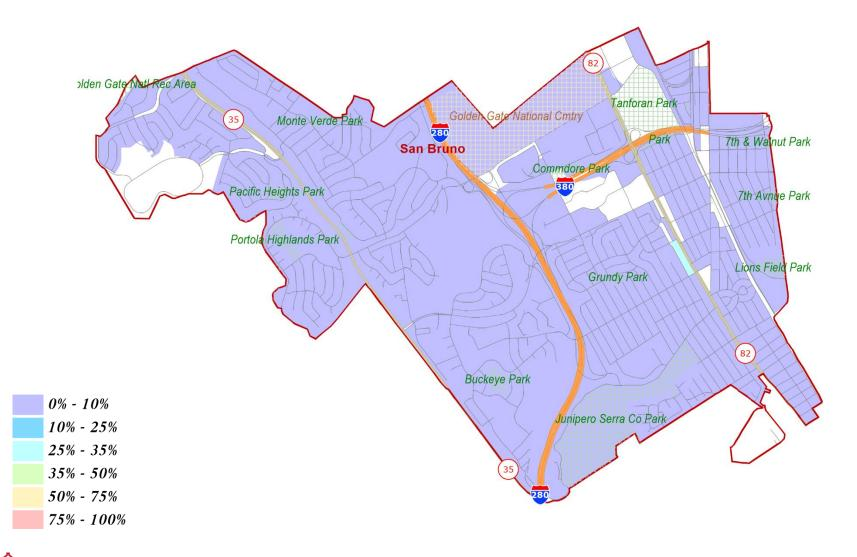
Total population data from the 2020 Decennial Census. Citizen Voting Age Pop., Age, Immigration, and other demographics from the 2015-2019 American Community Survey and Special Tabulation 5-year data.





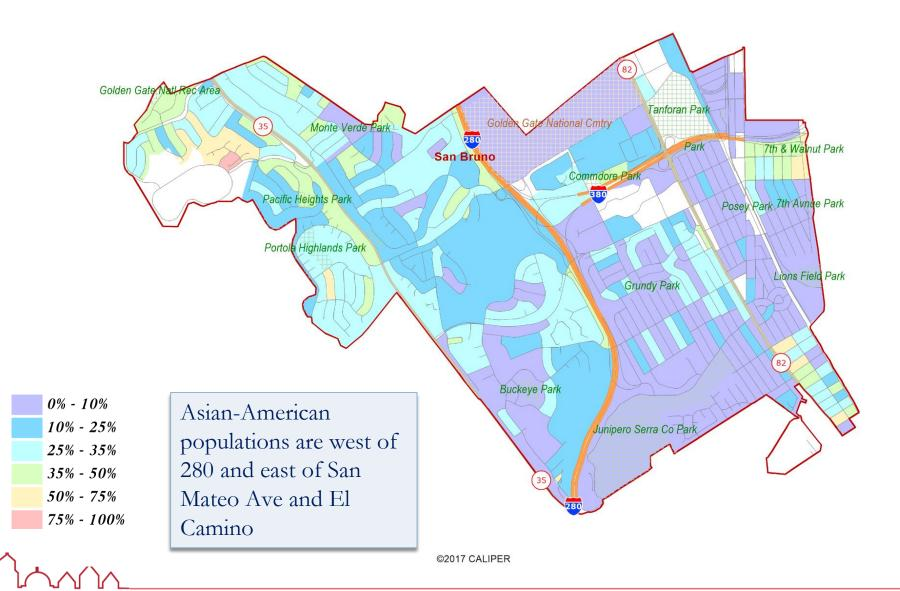


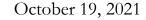
African-American CVAP





Asian-American CVAP





Speak Spanish at Home



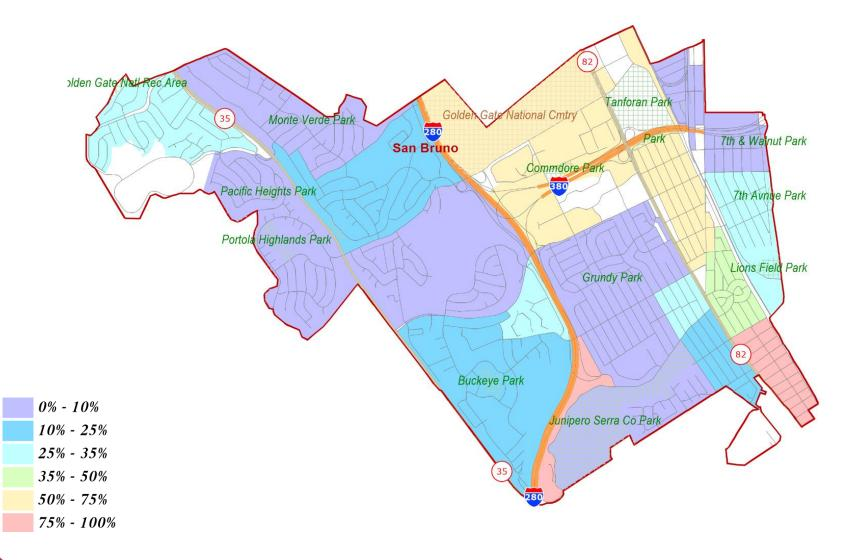


Children at Home





Renters





Beyond Neighborhoods: Defining "Communities of Interest"

Under California Elections Code, "community of interest" has a very specific definition in the context of redistricting:



A "community of interest" is a population that shares common social or economic interests that should be included <u>within a single district</u> for purposes of its effective and fair representation.



Definitions of "communities of interest" do **not** include relationships with political parties, incumbents, or political candidates.



What Defines YOUR Community?

Ask yourself...

What brings us together?

- Common social or economic interests
- Shared characteristics or experiences
- Similar issues or impacts of city policies

+

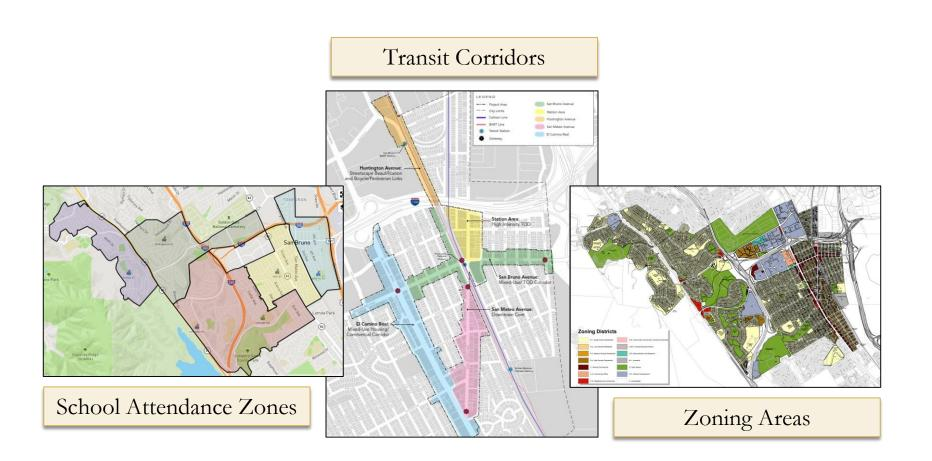
Where are we?

- Physical boundaries, such as highways or major roads, waterways, hills, etc.
- Areas around parks, schools, or other landmarks

Would my community be best represented within a single district?



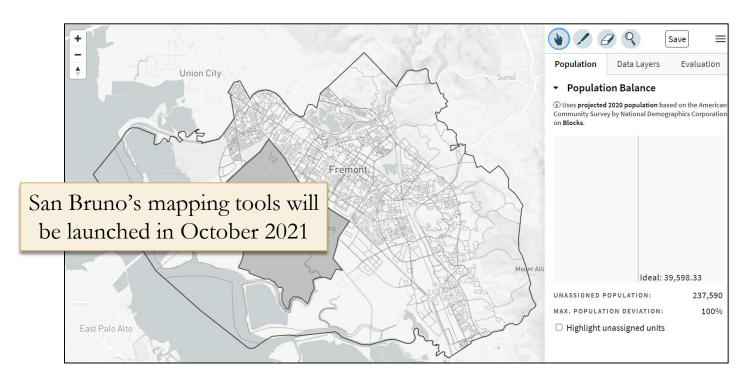
Possible Neighborhoods / Communities





Public Mapping Tools

- 1. Paper Participation Kit: Paper- and Excel-based map drawing tools
- 2. **DistrictR:** Easy-to-use online map drawing tool





Outreach

- Dedicated Website (shown on next slide)
- Email Outreach
- Social Media
- Media Engagement
- CityNet
- Print Flyers
- Community Workshops

Multiple languages available

We invite you to share this information with your friends and neighbors to help inform the process!



Discussion

What is your neighborhood and what are its boundaries?

What other notable areas are in the City, and what are their boundaries?

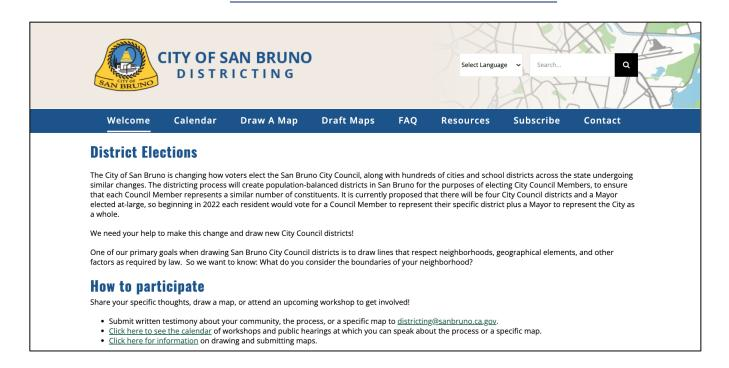
Any questions about the mapping tools?

Discussion to identify:

- "neighborhoods"
- "communities of interest . . . that should be included within a single district for purposes of its effective and fair representation."



Share Your Thoughts/Continue Engagement



Come to the first Community Workshop: Nov. 1 at 7 p.m.

Click "Subscribe" on DistrictingSanBruno.org to sign up for updates

Email: districting@sanbruno.ca.gov

